

### Bike Tour Guide

A guide to the signature bike tours of Dutchess County, New York.



A Storied Experience.

## Enjoy the Ride.

hills, winding roads, and magnificent views, you understand that there's a perfect harmony between revolutions of the wheel and a revelation of the world around you. Riders of all levels will enjoy these signature tours through the heart of the Hudson Valley, stopping at a variety of charming towns and quaint villages along the way. There's a story down every road in Dutchess County; hop on your bike and discover yours.





### How To Use This Guide

DUTCHESS COUNTY IS AN INCREDIBLE EXPERIENCE for bike riders of all levels. To make sure you get the most out of your bike tour, we've designed this guide to help you choose the tours that are right for you. From easy to advanced, each tour's grade is based on key factors like length and elevation. You can also use the map legend to gain insight into the type of road, amenities and facilities on your route of choice. So, all you need to do is find your road and enjoy the ride.

- 1 Beacon & Glenham

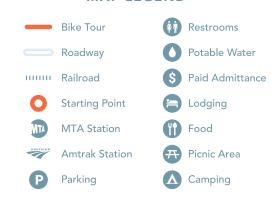
  EASY LENGTH 10.0 M ELEVATION GAIN 505 FT
- 2 Harlem Valley Rail Trail, Amenia/Wassaic Loop & Dover MODERATE LENGTH 52.3M ELEV. GAIN 1,125 FT
- 3 Pawling & Quaker Hill
  ADVANCED LENGTH 12.3 M ELEV. GAIN 925 FT
- Pleasant Valley & Staatsburg

  MODERATE LENGTH 22.3 M ELEV. GAIN 525 FT
- 5 Rhinecliff, Rhinebeck & Annandale-on-Hudson
  Part of the Empire State Trail

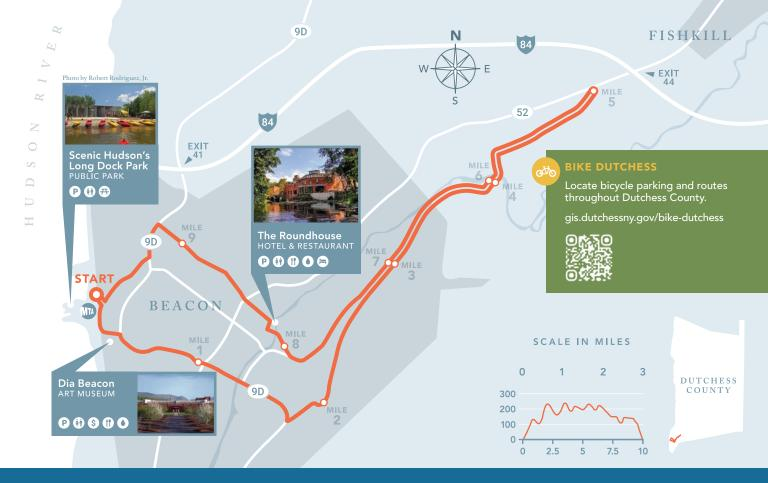
  MODERATE LENGTH 22.4 M ELEV. GAIN 525 FT
- 6 WRS Dutchess Rail Trail & Walkway Over the Hudson
  Part of the Empire State Trail

  EASY LENGTH 57.6 M ELEVATION GAIN 515 FT

#### MAP LEGEND







## Beacon & Glenham

EASY

LENGTH 10.0 M ELEVATION GAIN 505 FT

THIS ROUTE SURROUNDS THE CITY OF BEACON'S picturesque, walkable main street corridor and offers plenty to do if you'd like to make a pit stop or two. Don't miss Dia Beacon, a large collection of contemporary art housed in a former Nabisco box printing factory on the banks of the Hudson River. Sit for a while or launch a kayak on the river from Scenic Hudson's Long Dock Park. Enjoy a seasonal, locally-sourced meal with a view of Beacon Falls at The Roundhouse—a former factory transformed into a boutique hotel and award-winning restaurant.



5.8 LEFT on Maple St.
5.9 RIGHT on Washington Ave.
7.8 STRAIGHT on E. Main St.
7.9 VEER RIGHT to remain on E. Main St.
8.2 RIGHT on Main St.
8.3 LEFT on Verplanck Ave.
9.2 LEFT on North Ave.
9.5 RIGHT on Beekman St.
9.9 RIGHT on Railroad Dr.
10.0 RIDE COMPLETE




### Harlem Valley Rail Trail, Amenia/ Wassaic Loop & Dover

MODERATE

LENGTH **52.3 M** ELEV. GAIN **1,125** FT\*

A DAY SPENT IN THE HARLEM VALLEY IS ONE FILLED WITH fresh air, great food and inspiration. Visit the Wassaic Project in the hamlet of Wassaic and see contemporary art in the renovated Maxon Mills grain elevator. In Dover, take a short, easy hike to Dover Stone Church—a natural stone cave and stunning waterfall. Take in the scenic countryside as you ride into Amenia's hamlet of Leedsville for a bite at Troutbeck's restaurant. This historic estate has been a home to romantics, naturalists, and humanists for centuries. Next, in Millerton, take your pick from 250 varieties of tea, blended in Harney & Sons' factory, before pedaling along the Harlem Valley Rail Trail.





<sup>\*</sup>Elevation information excludes Rail Trail north of Millerton, but the path is relatively flat.

RIDE COMPLETE



# Pawling & Quaker Hill

**ADVANCED** 

LENGTH 12.3 M ELEV. GAIN 925 FT

village. Start or finish your day at McKinney & Doyle for madefrom-scratch baked goods and delicious American cuisine. Relax for a while at Lakeside Park and enjoy fishing, swimming and boating in Green Mountain Lake. Pedal through country vistas in the hamlet of Quaker Hill, an area colonized in the 1720s and understood to have been part of the Underground Railroad. Don't miss a chance to tour the John Kane House—

George Washington established his headquarters here for two

**START:** Pawling Train Station 0.0 LEFT on Charles Colman Blvd. **0.2 LEFT** on E. Main St. STRAIGHT on Quaker Hill Rd. 2.7 VEER LEFT at fork with Glen Arden Dr. to remain on Quaker Hill Rd. **3.3 VEER RIGHT** at fork with Reservoir Rd. to remain on Quaker Hill Rd. **4.2 LEFT** on Old Quaker Hill Rd.

LEFT on N. Quaker Hill Rd. 9.2 LEFT on Dewey Ln. RIGHT on Reservoir Rd. 11.0 RIGHT on State Rte. 55 **11.2 LEFT** on Old Rte. 22 11.3 STRAIGHT on Corbin Rd. 11.7 LEFT on Charles Colman Blvd. 12.3 RIDE COMPLETE

months during the Revolutionary War!

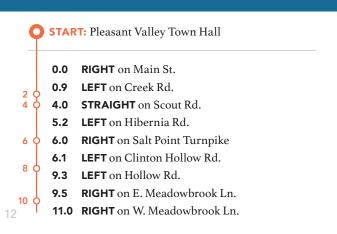


## Pleasant Valley & Staatsburg

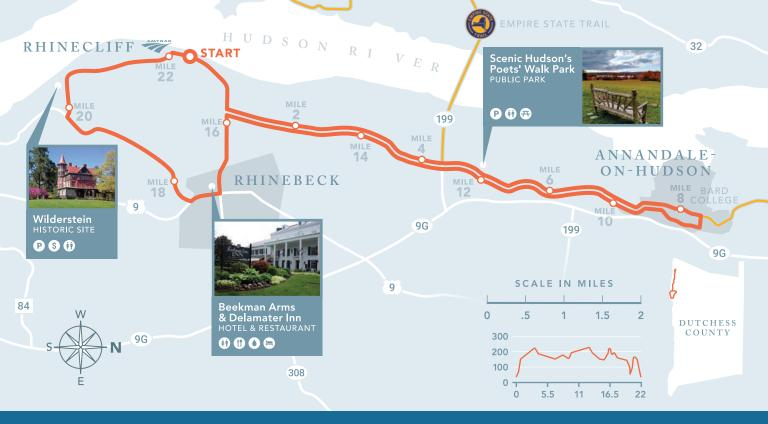
MODERATE

LENGTH 22.3 M ELEV. GAIN 525 FT

THE QUINTESSENTIAL COUNTRYSIDE RIDE, YOU'LL quickly realize why we call this place "Pleasant Valley." Visit Bower Park, which features an updated universally accessible playground for people of all abilities, a picnic area and access to forest trails. Enjoy award-winning wines from a tasting room with farmland views at Milea Estate Vineyards in Staatsburg, then enjoy some comfort food at the Village Restaurant & Pancake Factory in town—offering 30 varieties of pancakes and waffles, plus a gluten-free menu.



12 C	11.8	RIGHT on Hollow Rd.
14 O 16 O	12.7	LEFT on N. Quaker Ln.
	16.7	<b>LEFT</b> on Netherwood Rd.
18 O 20 O	17.8	RIGHT on Gretna Rd.; follow to end
	20.2	LEFT on Salt Point Turnpike
	20.3	RIGHT on Wigsten Rd.
	20.9	<b>STRAIGHT</b> on Sherow Rd.
	21.3	RIGHT on North Ave.
22 ¢	22.1	RIGHT on Main St.
	22.3	<b>LEFT</b> at Pleasant Valley Town Hall
	22.3	RIDE COMPLETE



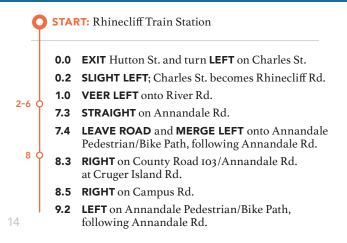
### Rhinecliff, Rhinebeck & Annandale-on-Hudson

Part of the Empire State Trail

**MODERATE** 

LENGTH 22.4 M ELEV. GAIN 525 FT

FOR A RIDE THAT'S BOTH SCENIC AND HISTORIC, BEGIN in the hamlet of Rhinecliff and head toward Bard College in Annandale-on-Hudson. Here you can visit Blithewood Gardens, the Hessel Museum of Art and the Fisher Center. Stop by Scenic Hudson's Poets' Walk Park in Red Hook for a picnic and spectacular views. Or have a meal in the Beekman Arms & Delamater Inn's landmark tavern in Rhinebeck—America's oldest continuously operating inn features a colonial tap room and an open-hearth fireplace. Don't miss the Wilderstein Historic Site in Rhinebeck—home of President Franklin D. Roosevelt's cousin and confidant, Margaret "Daisy" Suckley.







### WRS Dutchess Rail Trail & Walkway Over the Hudson

Part of the Empire State Trail

5-10

15-25

30

35

40

EASY LENGTH 57.6 M ELEVATION GAIN 515 FT\*

**START:** Dutchess Rail Trail Hopewell Trailhead

0.0 **EXIT** Parking & turn **RIGHT** on Dutchess Rail Trail

1.7 **CROSS** the Taconic State Parkway

14.8 TURN AROUND at Holmes Rd.

**27.9 CROSS** the Taconic State Parkway

29.6 CONTINUE PAST Hopewell Depot

32.1 CROSS NY-376

**39.2 CROSS** Dutchess Turnpike (Rte. 44)

**42.3 CONTINUE** onto Walkway Over the Hudson Path

43.6 TURN AROUND once across the river and head back using Walkway Over the Hudson Path

44.9 CONTINUE onto Dutchess Rail Trail

Hopewell Junction and check out the museum of the same name to learn about this former Maybrook rail corridor. Between Hopewell Junction and Pawling, pass by dense woods, farm fields, ponds and wetlands. Grab a bite at P.C.'s Paddock or Lola's Café in Poughkeepsie, or enjoy your own snacks with a stop at College Hill Park, the largest park in the City of Poughkeepsie, where you'll find trails, playgrounds, and a golf course. And the Walkway Over the Hudson—the

longest elevated pedestrian bridge in the world—provides

vehicular traffic. Start at the **Hopewell Depot** trailhead in

45 Q 50-55 Q **48.0 CROSS** Dutchess Turnpike (Rte. 44) **55.1 CROSS** NY-376

spectacular views of the Hudson River Valley.

57.6 REACH Hopewell Trail Parking

57.6 RIDE COMPLETE

\*Elevation information excludes Rail Trail east of Hopewell Junction, but the path is relatively flat.

Here we've provided our Dutchess County portion of the **Empire State Trail**, which is a 750-mile path connecting people to New York's spectacular natural beauty, cultural heritage, iconic landscapes and unparalleled outdoor recreation opportunities. The trail connects urban centers, village main streets and rural communities from New York City through the Hudson River Valley, west to Buffalo along the historic Erie Canal, and north to the Adirondacks. For more information, visit empiretrail.ny.gov.

## Shops, Rentals and Events

#### **BIKEWAY** Multiple locations

Bike rentals available within walking distance of the Beacon Train Station. Locks and rider helmets included. Reservations available online.

Beacon

430 Main St., Beacon, NY 12508 (845) 765-2487 | bikeway.com Wappingers Falls

1581 Route 376, Wappingers Falls, NY 12590 (845) 463-7433 | bikeway.com

#### BREAKAWAY CYCLES, INC. Rhinebeck

Full-service shop performing repairs and tune-ups. Full selection of bikes for sale.

6795 Route 9, Building B, Rhinebeck, NY 12572 (845) 516-4849 | breakawaycycles.bike

#### **CITY BIKE RENTALS** Poughkeepsie

Bike rental shop convenient to the Walkway Over the Hudson and the Dutchess Rail Trail. Reservations preferred.

115 Parker Ave., Poughkeepsie, NY 12601
(845) 486-4100 | citybikerentalspk.com

#### **COLD SPRING BIKE RENTAL & TOURS Beacon**

All-inclusive bike rental company providing individual bike rentals and tours on- and off-road.

Scenic Hudson's Long Dock Park, 23 Long Dock Rd. Beacon, NY 12508 (near South East parking lot) (845) 390-1932 | coldspringbikerentaltours.com

#### PEDEGO ELECTRIC BIKES Beacon

Rent assorted types of Pedego electric bikes hourly, daily or weekly. Shop for Pedego bikes and accessories.

332 Fishkill Ave., Beacon, NY 12508
(845) 863-9301 | pedegoelectricbikes.com/dealers/beacon

#### **PV BICYCLE SHOP** Pleasant Valley

Repairs, large selection of new and used bikes. Accessories for beginners and pros. Rentals available. 1557 Main St./Route w44, Pleasant Valley, NY 12569 (845) 635-3161 | pvbikeshop.com

#### RHINEBECK BICYCLE SHOP Rhinebeck

Service repairs, daily rentals, sales & accessories, group rides.

10 Garden St., Rhinebeck, NY 12572 (845) 876-4025

#### **EVENTS**

#### APRIL - OCTOBER

#### **EMPIRE STATE TRAIL TOUR**

Runs monthly and is a supported 35-mile ride along the Maybrook Trailway between the Brewster and Poughkeepsie train stations. | bikehudsonvalley.com

#### JUNE


#### **DISCOVER HUDSON VALLEY RIDE**

Routes range from 15 to 100 miles; all routes begin and end at Victor C. Waryas Park in Poughkeepsie. | bike.nyc

#### SUMMER

#### CYCLE THE HUDSON VALLEY TOUR

A fully supported, seven-day, 200-mile tour from the Albany area to New York City along the Hudson River section of the Empire State Trail.  $\mid$  ptny.org



The train is an easy and convenient way to get your bike to Dutchess County. Just check your local train schedules and get you and your bike on board.



amtrak.com/bring-your-bicycle-onboard

18









For digital versions of all maps please visit

DutchessTourism.com/bikeride

#### **DUTCHESSTOURISM.COM**

To the best of our knowledge, the information in this guide is correct as of 11/1/23. We recommend that you contact a site before visiting. This guide lists only those sites that are open to the general public and wish to be included. Listings do not represent an endorsement. The programs provided by this agency are partially funded by monies received from the County of Dutchess.

® I LOVE NEW YORK is a registered trademark and service mark of the New York State Department of Economic Development; used with permission.